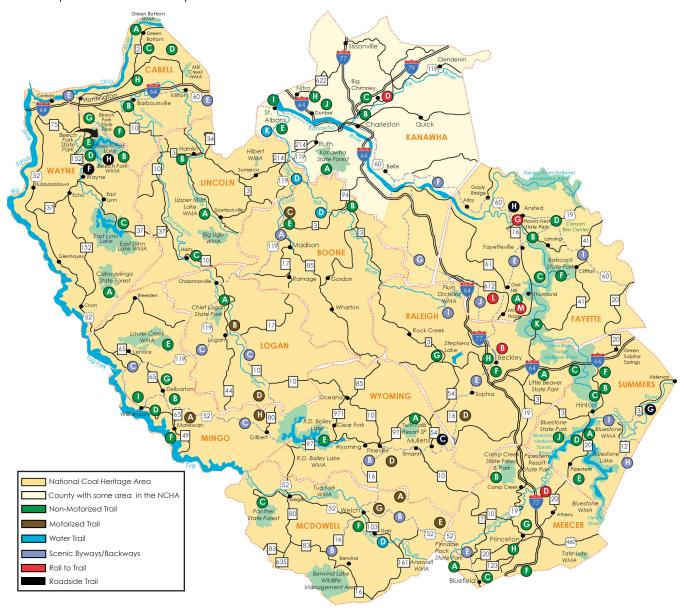
CHAPTER FIVE Trail Inventory By County

Below is a map created by WMTH Corporation featuring the locations of the public parks, major rivers and lakes and multi-county trail systems within the National Coal Heritage Area. A larger print out of the map is provided on the following page which includes the locations of the smaller trail systems throughout the 13-county region.

A listing and detailed information of all known public trails within the National Coal Heritage Area in alphabetical order is provided in APPENDIX E of this document.



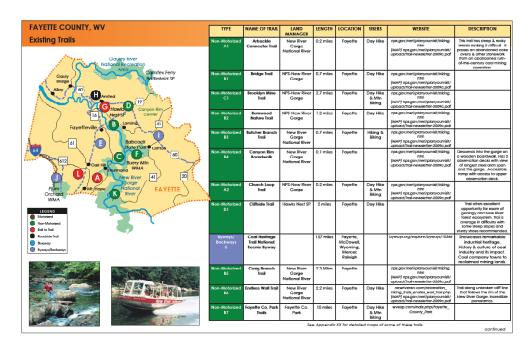
WMTH Corporation also created individual maps for each of the thirteen NCHA counties featuring the location of all known public trails within each of the counties along with charts listing the names of each of the trails. Also included on the charts are the land managers for each trail, the trail length, type of trail, description of the trail itself and websites featuring information on either the trail or the land manager for that particular trail system.

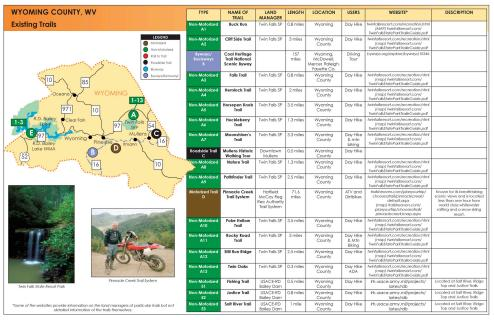
Chapter Five Page 52

CHAPTER FIVE: Trail Inventory By County

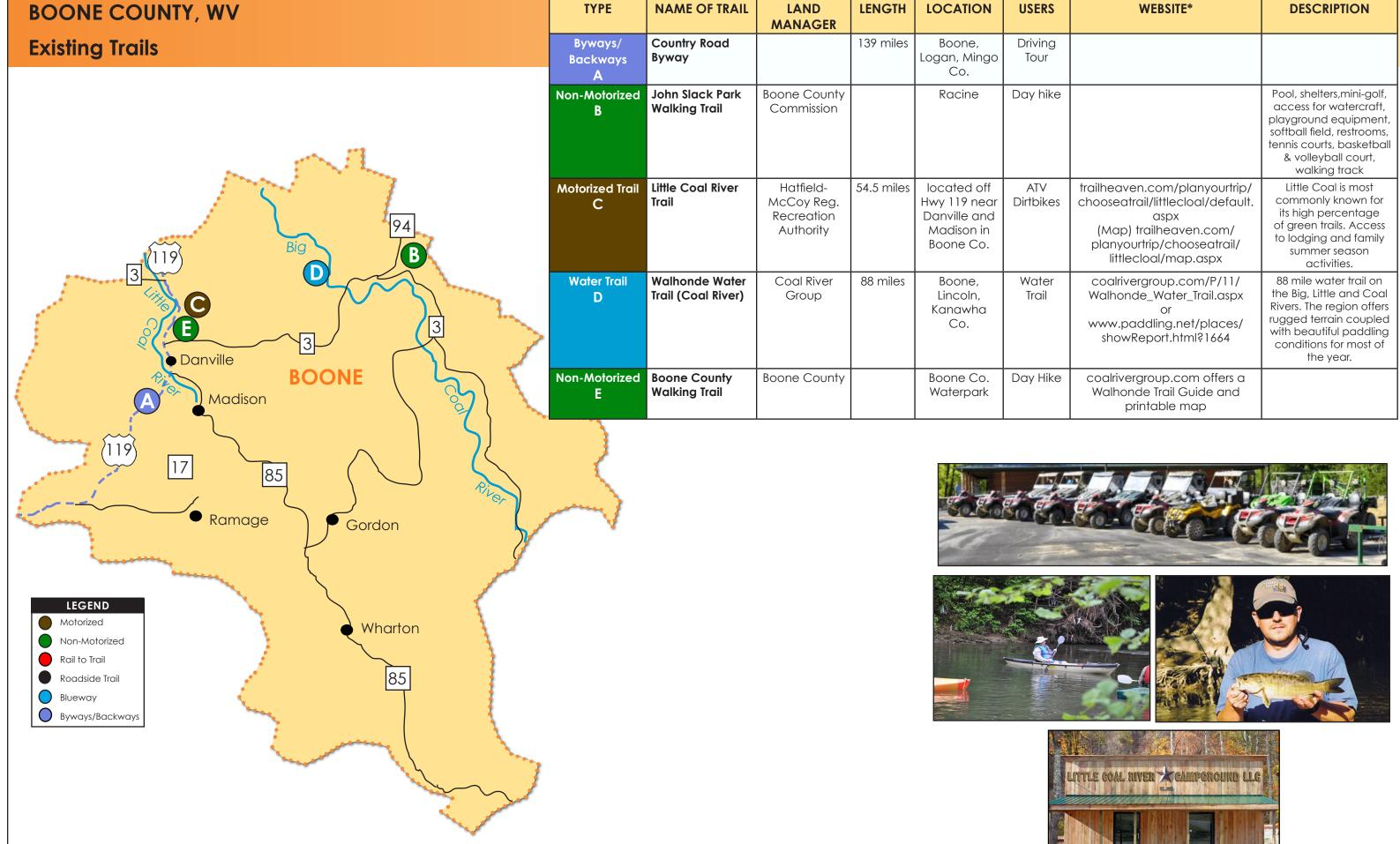
When available, website addresses of detailed maps of the individual trails were also noted on the charts.

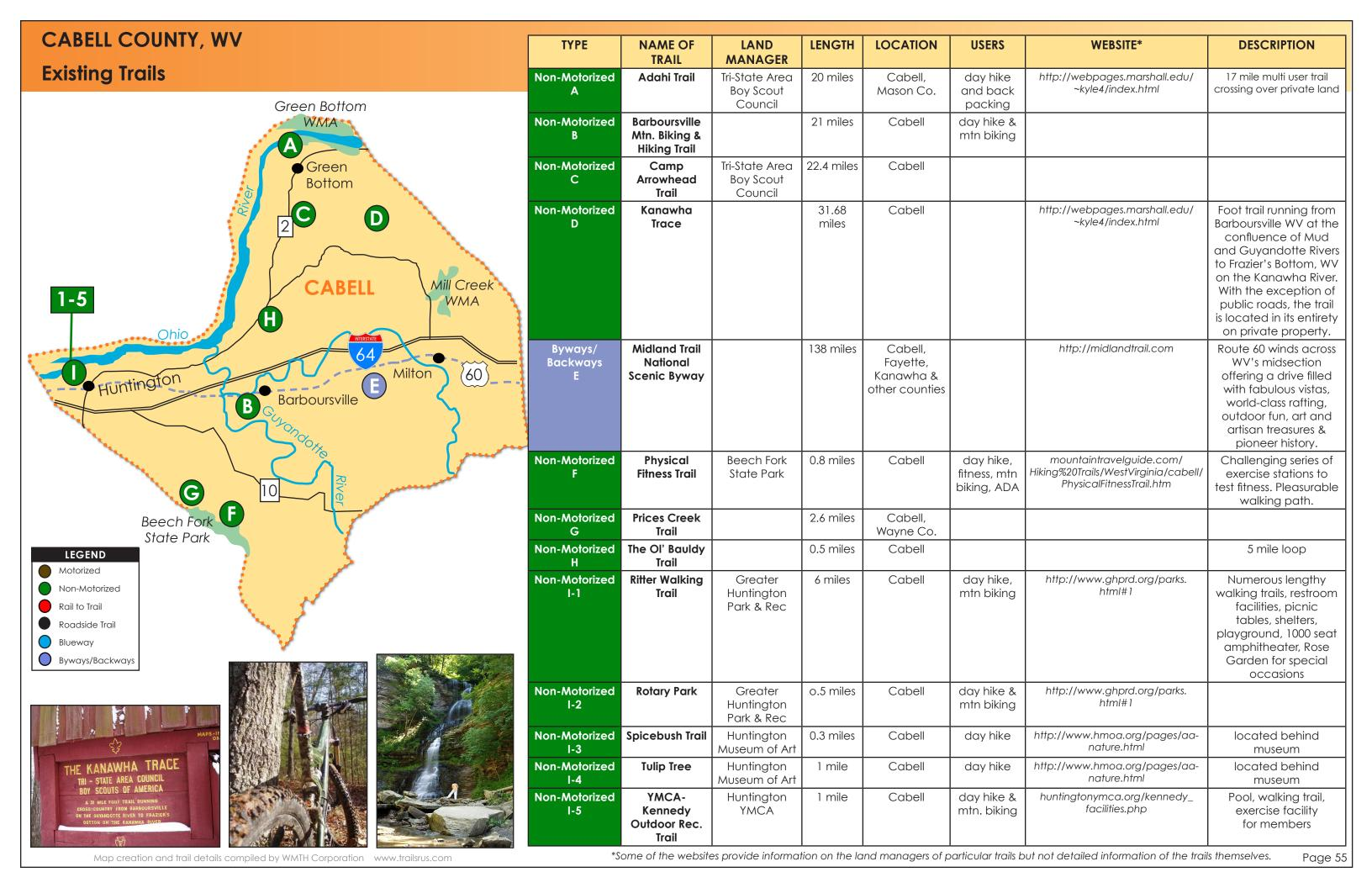
Individual maps and charts similar to those featured below were created for the counties of Boone, Cabell, Fayette, Kanawha, Lincoln, Logan, McDowell, Mercer, Mingo, Raleigh, Summers, Wayne, Wyoming and are included in this chapter.





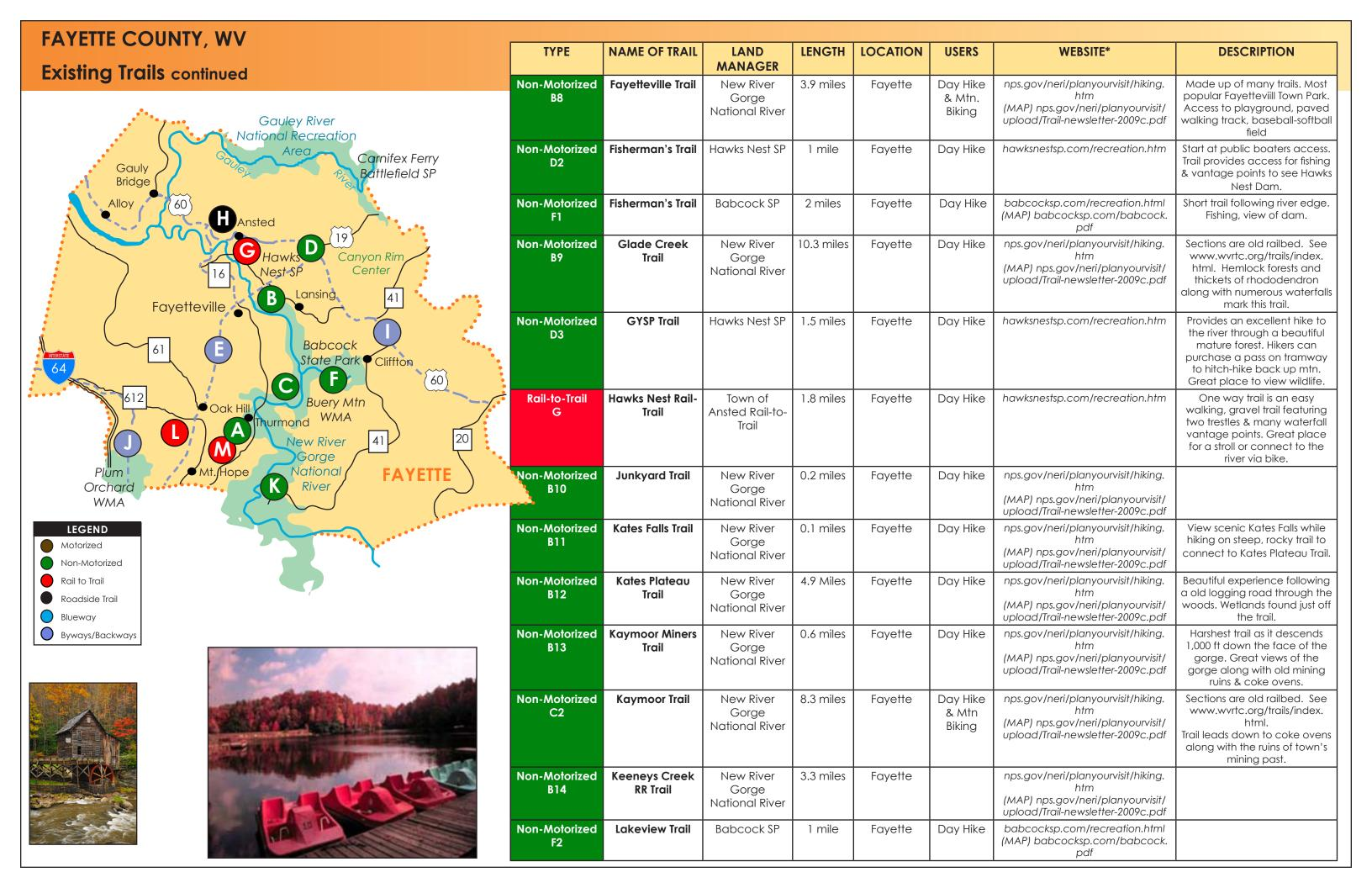
Chapter Five Page 53



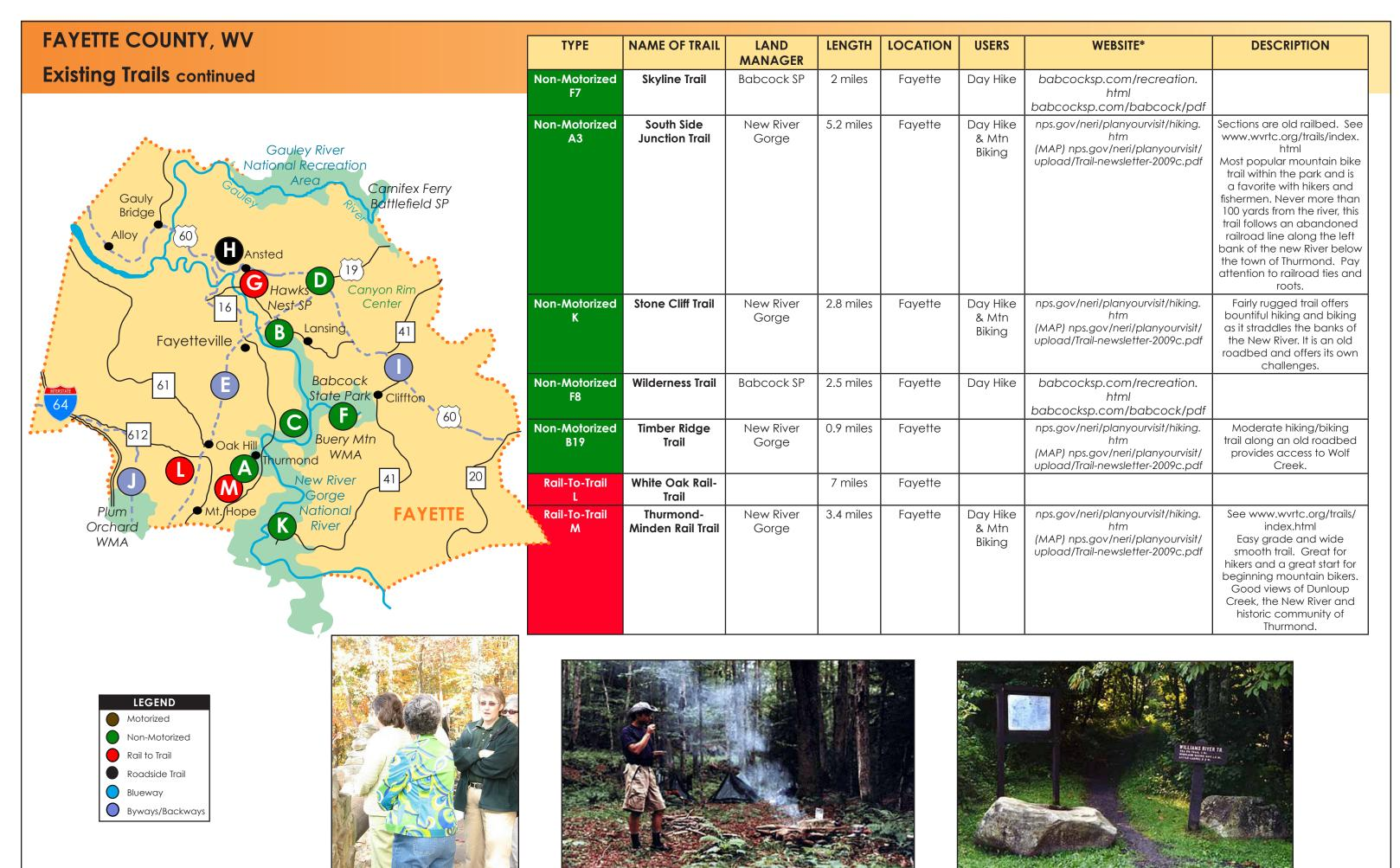


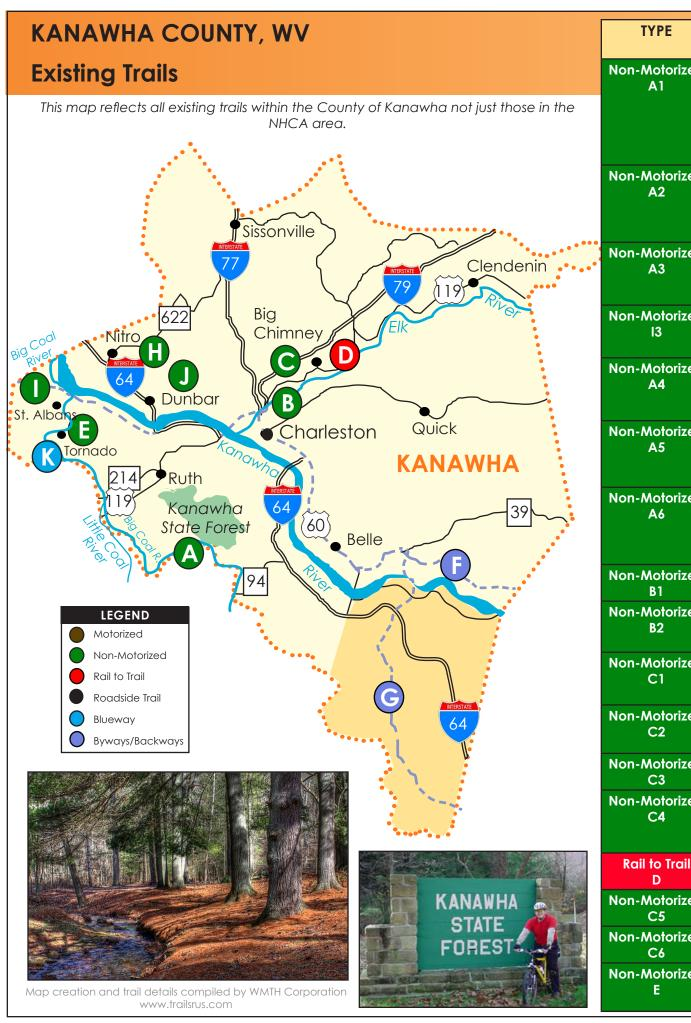
FAYETTE COUNTY, WV TYPE NAME OF TRAIL LAND LENGTH LOCATION **USERS WEBSITE* DESCRIPTION MANAGER Existing Trails** Non-Motorized **Arbuckle New River** 0.2 miles Day Hike nps.gov/neri/planyourvisit/hiking. This trail has steep & rocky Fayette terrain making it difficult. It **A1 Connector Trail** Gorge (MAP) nps.gov/neri/planyourvisit/ passes an abandoned coke National River upload/Trail-newsletter-2009c.pdf ovens & other stonework Gauley River from an abandoned turn-National Recreation of-the-century coal mining operation. Carnifex Ferry NPS-New River nps.gov/neri/planyourvisit/hiking. **Non-Motorized Bridge Trail** 0.7 miles Fayette Day Hike Gauly Battlefield SP **B1** Gorge Bridge (MAP) nps.gov/neri/planyourvisit/ upload/Trail-newsletter-2009c.pdf **Non-Motorized Brooklyn Mine** NPS-New River 2.7 miles Fayette Day Hike nps.gov/neri/planyourvisit/hiking. C1 Trail Gorge & Mtn (MAP) nps.gov/neri/planyourvisit/ Biking upload/Trail-newsletter-2009c.pdf **Non-Motorized Burnwood** NPS-New River 1.2 miles Fayette Day Hike nps.gov/neri/planyourvisit/hiking. Center **B2 Nature Trail** Gorge (MAP) nps.gov/neri/planyourvisit/ upload/Trail-newsletter-2009c.pdf Fayetteville **Non-Motorized Butcher Branch** New River 0.7 miles Fayette Hiking & nps.gov/neri/planyourvisit/hiking. **B3** Trail Gorge Biking (MAP) nps.gov/neri/planyourvisit/ Babcock 61 National River upload/Trail-newsletter-2009c.pdf State Park nps.gov/neri/planyourvisit/hiking. **Non-Motorized** Canyon Rim New River 0.1 miles Fayette Descends into the garge on 60 a wooden boardwalk. Has 2 **B4 Boardwalk** Gorge (MAP) nps.gov/neri/planyourvisit/ observation decks with view National River Buery Mtn upload/Trail-newsletter-2009c.pdf of longest steel arch span and the gorge. Accessible ramp with access to upper lew River observation deck. **Non-Motorized Church Loop** NPS-New River 0.2 miles Fayette Day Hike nps.gov/neri/planyourvisit/hiking. National Plüm **A2** Trail Gorge & Mtn (MAP) nps.gov/neri/planyourvisit/ Orchard Biking upload/Trail-newsletter-2009c.pdf WMA Non-Motorized **Cliffside Trail** Hawks Nest SP hawksnestsp.com/recreation.htm Trail offers excellent 2 miles Fayette Day Hike LEGEND opportunity for exam of D1 geology and New River Motorized forest ecosystem. Trail is Non-Motorized average in difficulty with some steep slopes and Rail to Trail sturdy shoes recommended. Roadside Trail Byways/ **Coal Heritage** 157 miles Fayette, Driving byways.org/explore/byways/10346 Showcases remarkable Blueway **Trail National Backways** McDowell, tour industrial heritage. Byways/Backways Scenic Byway Wyoming, History & culture of coal industry and its impact. Mercer, Raleigh Coal company towns to reclaimed mining lands. 2.3 Miles **Non-Motorized** Craig Branch New River Fayette nps.gov/neri/planyourvisit/hiking. **B5** Trail Gorge (MAP) nps.gov/neri/planyourvisit/ National River upload/Trail-newsletter-2009c.pdf Non-Motorized Endless Wall Trail 2.2 miles Trail along unbroken cliff line New River Fayette Day Hike newriverwv.com/recreation_ hiking_trails_endles_wall_trail.php that follows the rim of the **B6** Gorge New River Gorge. Incredible (MAP) nps.gov/neri/planyourvisit/ National River upload/Trail-newsletter-2009c.pdf panoramas. **Non-Motorized** Fayette Co. Park Fayette Co. 10 miles Day Hike wvexp.com/indix.php/Fayette_ Fayette County_Park **B7 Trails** Park & Mtn Biking

Map creation and trail details compiled by WMTH Corporation www.trailsrus.com



FAYETTE COUNTY, WV TYPE NAME OF TRAIL LAND LENGTH LOCATION **USERS WEBSITE* DESCRIPTION Existing Trails** continued **MANAGER Non-Motorized Long Point Trail New River** Fayette Day Hike nps.gov/neri/planyourvisit/hiking. Hiking here is not 1.6 miles recommended for those B15 Gorge & Mtn (MAP) nps.gov/neri/planyourvisit/ afraid of heights! Large rock Biking National River Gauley River upload/Trail-newsletter-2009c.pdf outcropping with the best view of the Gorge. Caution National Recreation should be used. Carnifex Ferry **Non-Motorized** Lover's Leap Hawks Nest SP 0.3 miles Fayette Day Hike hawksnestsp.com/recreation.htm Starts at the tram upper Gauly Battlefield SP station and travels down Bridge **D4** Trail a steep grade of wood steps and a series of grade changes to a rock outcropping. Trail is rigorous exercise traveling along uneven wood and rock surfaces. Non-Motorized **Manns Creek** Babcock SP 2 miles Fayette Day Hike babcocksp.com/recreation.html F3 (MAP) babcocksp.com/babcock. Gorge Fayetteville **Roadside Trail Midland Trail** 1.7 miles Fayette Road H **Bikeway Bikes** Babcock 61 **Midland Trail** 138 miles Fayette, midlandtrail.com Byways/ State Park **Backways National Scenic** Kanawha, Cabell & Byway other **Non-Motorized Mountain Health** Babcock SP 0.3 miles gis.wvdot.com/gti/Trails/trail_ Fayette Day Hike Trail usg_pdfs/Fayette.pdf **Non-Motorized** Narrow Gauge Babcock SP 3.5 miles Fayette Day Hike babcocksp.com/recreation. Sections are old railbed. See www.wvrtc.org/trails/index. F5 Trail & Mtn html babcocksp.com/babcock/pdf Biking National Plüm **Non-Motorized** NPS-New nps.gov/neri/planyourvisit/hiking. **New River** 1.6 miles Fayette Day Hike Orchard C3 Bridge River Gorge WMA (MAP) nps.gov/neri/planyourvisit/ (Kaymoor upload/Trail-newsletter-2009c.pdf Area) LEGEND Fayette Non-Motorized Nuttall Mine Trail New River 0.4 miles nps.gov/neri/planyourvisit/hiking. coalcampususa.com/sowv/ Motorized river/nuttalburg/nutalburg. **B16** Gorge Non-Motorized (MAP) nps.gov/neri/planyourvisit/ htm National River upload/Trail-newsletter-2009c.pdf Rail to Trail nps.gov/neri/planyourvisit/hiking. **Non-Motorized** Nuttallburg New River 0.4 miles Fayette coalcampususa.com/sowv/ Roadside Trail river/nuttalburg/nutalburg. B17 **Tipple Trail** Gorge Blueway (MAP) nps.gov/neri/planyourvisit/ htm National River upload/Trail-newsletter-2009c.pdf Byways/Backways Winding its way for 44 **Paint Creek** 42 miles Fayette, Byways/ paintcreekscenictrail.com/ miles through breathtaking State Scenic Kanawha, **Backways** scenery, visitors can learn Trail Raleigh Co. about the natural, historic, and cultural heritage of Paint Creek Polls Plateau Non-Motorized New River 4.5 miles nps.gov/neri/planyourvisit/hiking. Cross several creeks on this Fayette Day Hike looped trail. Passes through **B18** Trail Gorge (MAP) nps.gov/neri/planyourvisit/ an upland forest and past an upload/Trail-newsletter-2009c.pdf old farm. Places where trail becomes ambiguous. Topo maps are recommended. 0.5 miles Non-Motorized **Rocky Trail** Babcock SP Fayette Day Hike babcocksp.com/recreation. F6 html babcocksp.com/babcock/pdf Page 58





TYPE	NAME OF TRAIL	LAND MANAGER	LENGTH	LOCATION	USERS	WEBSITE*	DESCRIPTION
Non-Motorized A1	#1 Store	Kanawha State Forest	0.3 miles	Kanawha	day hike, mtn biking	kanawhastateforest.com/hiking. html (MAP) kanawhastateforest.com/ kanawhastate.pdf	Short trail starting near the bathhouse in the campground and ending on Pine Ridge Trail. Non campers park at campground entrance & hike to this trail. Moderate
Non-Motorized A2	Alligator Rock Trail	Kanawha State Forest	0.5 miles	Kanawha	day hike, mtn biking	kanawhastateforest.com/hiking. html (MAP) kanawhastateforest.com/ kanawhastate.pdf	Steep trail beginning on Shrewsbury Hollow Road above the pool and ending on Middle Ridge Rd. Moderate to difficult.
Non-Motorized A3	Ballard	Kanawha State Forest	1.5 miles	Kanawha	day hike, mtn biking	kanawhastateforest.com/hiking. html (MAP) kanawhastateforest.com/ kanawhastate.pdf	
Non-Motorized 13	Barnette Conservation Preserve Trail	Barnette Conservation Preserve	1+ miles	Kanawha	day hike, biking, equestrian	(INFO & MAP) www.coalrivergroup. com/P/3/Barnette_Preserve.aspx	Trail built by the volunteers of the Coal River Group. www.coalrivergroup.com
Non-Motorized A4	Beech Glen Trail	Kanawha State Forest	1.5 miles	Kanawha	day hike, mtn biking	kanawhastateforest.com/hiking. html (MAP) kanawhastateforest.com/ kanawhastate.pdf	Starts in Polly Hollow and ascends to Wildcat Ridge Trail. Moderate.
Non-Motorized A5	Black Bear Mountain Bike Trail	Kanawha State Forest	1 mile	Kanawha	day hike, mtn biking	kanawhastateforest.com/hiking. html (MAP) kanawhastateforest.com/ kanawhastate.pdf	
Non-Motorized A6	CCC Snipe Trail	Kanawha State Forest	0.8 miles	Kanawha	day hike, mtn biking	kanawhastateforest.com/hiking. html (MAP) kanawhastateforest.com/ kanawhastate.pdf	Interpretive trail starts at the group camp area behind the pool and ends at Shrewsbury Hollow and Mossy Rock Trail. Easy.
Non-Motorized B1	Charleston Riverfront Trail	Charleston Parks & Rec	5 miles	Kanawha	day hike, mtn biking	cityofcharleston.org/government/ city-departments/parks-recreation	
Non-Motorized B2	Coonskin Fitness Trail	Kanawha Co. Parks & Rec	1 mile	near Charleston, Kanawha Co	Day hike, fitness	www.kcprc.com maps are available at park	Located at Coonskin Park
Non-Motorized C1	Coonskin Nature Trail	Kanawha Co. Parks & Rec	1.5 miles	Big Chimney Kanawha Co	day hike, inter. center	www.kcprc.com maps are available at park	Located at Coonskin Park
Non-Motorized C2	Cougar Trail	Kanawha Co. Parks & Rec	1.4 miles	Coonskin Kanawha Co	day hike	www.kcprc.com maps are available at park	Located at Coonskin Park with portions crossing onto private land.
Non-Motorized C3	Cub Trail	Kanawha Co. Parks & Rec	0.4 miles	Coonskin Kanawha Co	day hike	www.kcprc.com maps are available at park	Located at Coonskin Park
Non-Motorized C4	Davis Creek	Kanawha Co. Parks & Rec	2.5 miles	Coonskin Kanawha Co	day hike, mtn biking	kanawhastateforest.com/hiking. html (MAP) kanawhastateforest.com/ kanawhastate.pdf	
Rail to Trail D	Elk River Rail to Trail	Kanawha Co. Parks & Rec	1 miles	Kanawha	day hike, mtn biking	wvrtc.org/trails/index.html Maps available at park	
Non-Motorized C5	Fern Trail	Kanawha Co. Parks & Rec	0.2 miles	Coonskin Kanawha Co	day hike	www.kcprc.com maps are available at park	Located at Coonskin Park
Non-Motorized C6	Fire Trail	Kanawha Co. Parks & Rec	0.7 miles	Coonskin Kanawha Co	day hike	www.kcprc.com maps are available at park	Located at Coonskin Park
Non-Motorized E	Fitness Greenway Trail	City of Tornado		Meadow Wood Park	day hike, handicap accessible	(INFO) www.kcprc.com/ meadowood_park.htm (no map)	Riverfront walking trail built by Coal River Group volunteers

KANAWHA COUNTY, WV **TYPE NAME OF TRAIL LAND LENGTH LOCATION USERS WEBSITE* DESCRIPTION Existing Trails** - Continued **MANAGER Non-Motorized Garden Trail of** Charleston 0.5 miles Kanawha day hike cityofcharleston.org/government/ city-departments/park-recreation В3 the Five Senses Parks & Rec follows an old gas well **Non-Motorized Hemlock Falls** Kanawha 0.8 miles Kanawha day hike, mtn kanawhastateforest.com/hiking. MIDLAND road out of Polly Hollow to html **A7** State Forest Trail biking TRAIL (MAP) kanawhastateforest.com/ Boundary Rd. Moderate kanawhastate.pdf difficulty. ssonville Non-Motorized **Hemlock Trail** 0.5 miles Located in Coonskin Park Kanawha Kanawha day hike kcprc.com Maps available at the park State Forest **C7** Clendenin Non-Motorized 0.8 miles Kanawha kanawhastateforest.com/hiking. Trail starts behind Shelter **Johnson Hollow** Kanawha day hike, mtn html #7 and ends at Middle Trail State Forest biking **A8** (MAP) kanawhastateforest.com/ Ridge Rd., Easy to kanawhastate.pdf moderate. Chimney Non-Motorized **Lindy Trail** Kanawha 0.5 miles Kanawha day hike, cross kanawhastateforest.com/hiking. Steep trail ascends from the shooting range road State Forest **A9** county skiing (MAP) kanawhastateforest.com/ up to Middle Ridge Rd. kanawhastate.pdf near the top of Alligator Rock Trail. Moderate to difficult. **Logtown Hollow Non-Motorized** 0.8 miles Kanawha day hike kanawhastateforest.com/hikina Begins behind Shelter#3 Kanawha Quick Charleston and ends of Middle Ridge html A10 Trail State Forest (MAP) kanawhastateforest.com/ Road. Easy to moderate. **KANAWHA** kanawhastate.pdf **Non-Motorized Mary Draper** Mary Ingles 10 miles Kanawa Majority is maryinglestrailblazers. homestead.com/index.html A11 **Ingles Trail** Trail Blazers/ - being still under (MAP) kanawhastateforest.com/ WV Scenic development developed State Forest kanawhastate.pdf Trails Assoc Middle Ridge Trail Non-Motorized kanawhastateforest.com/hiking. Kanawha 3 miles Kanawha Day hike, mtn A12 State Forest biking (MAP) kanawhastateforest.com/ kanawhastate.pdf LEGEND **Midland Trail** 138 miles Kanawha, **Driving Tour** Byways & www.midlandtrail.com **Backways National Scenic** Cabell, Motorized Favette and Byway Non-Motorized other co. Rail to Trail Non-Motorized **Mossy Ridge Trail** Kanawha 0.8 miles Kanawha day hike, mtn kanawhastateforest.com/hiking. Roadside Trail A13 State Forest biking (MAP) kanawhastateforest.com/ Blueway kanawhastate.pdf Byways/Backways **Mossy Rock Trail Non-Motorized** Kanawha 0.8 miles day hike, mtn kanawhastateforest.com/hiking. Kanawha A14 State Forest biking (MAP) kanawhastateforest.com/ kanawhastate.pdf Non-Motorized 0.8 miles day hike, mtn Northgate Charleston Kanawha **Business Park B4** Parks & Rec biking Non-Motorized kanawhastateforest.com/hiking. Oak Rock Trail Kanawha 1.5 miles Kanawha day hike, mtn html A15 State Forest biking (MAP) kanawhastateforest.com/ kanawhastate.pdf Non-Motorized Located in Coonskin Park Oak Trail Kanawha Co. 0.3 miles Kanawha day hike kcprc.com **C8** Maps available at Park Parks & Rec Non-Motorized Steep trail starts just **Overlook Rock** Kanawha 1.5 miles Kanawha day hike kanawhastateforest.com/hiking. south of the pool and html A16 Trail State Forest (MAP) kanawhastateforest.com/ ends in #2 Store Hollow. kanawhastate.pdf Follow blazes. Follws an access road then south. Moderate to difficult.

Page 61

Davis Creek Trail

KANAWHA COUNTY, WV **TYPE** NAME OF TRAIL LAND LENGTH LOCATION **USERS WEBSITE* DESCRIPTION** MANAGER **Existing Trails** - Continued **Paint Creek State** 42 miles **Driving Tour** Byways & Kanawha **Backways** Raleigh, Scenic Byway G Fayette 0.8 miles Non-Motorized **Pigeon Roost Trail** Kanawha Kanawha day hike, mtn Not listed on website A17 State Forest biking 1.5 miles Non-Motorized Pine Ridge Trail to Kanawha Kanawha day hike, mtn kanawhastateforest.com/hiking. **Dunlap Hollow** State Forest html A18 biking (MAP) kanawhastateforest.com/ sonville kanawhastate.pdf **Non-Motorized** Polecat Trail Kanawha 1.5 miles Kanawha day hike, mtn kanawhastateforest.com/hiking. Clendenin html A19 State Forest biking (MAP) kanawhastateforest.com/ Rattlesnake kanawhastate.pdf Big Non-Motorized **Polly Trail** 1.5 miles day hike, mtn kanawhastateforest.com/hiking. Starts in Dunlop Hollow Kanawha Kanawha Chimne html Picnic Area. Moderate A20 State Forest biking (MAP) kanawhastateforest.com/ with steep sections. kanawhastate.pdf Non-Motorized Rattlesnake Trail Kanawha 1 mile Kanawha day hike, mtr kanawhastateforest.com/hiking. Starts near main road at mouth of Rattlesnake html **A21** State Forest biking (MAP) kanawhastateforest.com/ Hollow. Moderate to Quick Charleston kanawhastate.pdf Ridenour Park Along with walking trail, **Non-Motorized Ridenour Lake** 1 mile City of Nitro, day hike Nitro Redenour Park KANAWHA (304) 755-0705 there is a playground and Kanawha **Non-Motorized Rocky Ridge Trail** Kanawha 2 miles Kanawha day hike, mtn kanawhastateforest.com/hiking. Shelter #5. Portion of the Kanawha trail follows a ridgetop gas **A22** State Forest biking 60 State Forest (MAP) kanawhastateforest.com/ well road. Moderate with kanawhastate.pdf steep sections. **Non-Motorized** day hike, kanawhastateforest.com/hiking. Wheelchair accessible Spotted Kanawha 1 mile Kanawha html A23 Salamander State Forest interpretive trail across the road from (MAP) kanawhastateforest.com/ the riding stables ADA kanawhastate.pdf **Non-Motorized** St. Albans Bike St. Albans City 0.5 miles stalbanswv.com/parks.shtml Kanawha walking/ **LEGEND** Trail Park bicycle trail Motorized St. Albans Nature 0.5 miles **Non-Motorized** St. Albans City Kanawha day hike stalbanswv.com/parks.shtml Non-Motorized of Park 12 Trail Rail to Trail G **Non-Motorized** 1.5 miles kanawhastateforest.com/hiking. **Teaberry Trail** Kanawha Kanawha day hike, mtn Roadside Trail A24 html State Forest biking (MAP) kanawhastateforest.com/ Blueway kanawhastate.pdf Byways/Backways **Non-Motorized White Hollow Trail** Kanawha 2 miles day hike, mtn kanawhastateforest.com/hiking. Starts on the southern end Kanawha html of Davis Creek Trail and A25 State Forest biking (MAP) kanawhastateforest.com/ ends across from Dunlop kanawhastate.pdf Hollow. Moderate. Wildcat Ridge **Non-Motorized** kanawhastateforest.com/hiking. Kanawha 2 miles Kanawha day hike, mtn A26 Trail State Forest biking (MAP) kanawhastateforest.com/ Kanawha Parks & Rec kanawhastate.pdf **Dunbar Parks** 0.6 miles cityofdunbarwv.com/node/11 Trail is located in Wine **Non-Motorized Wine Cellar** Kanawha day hike, Nature Trail & Rec interpretive. mtn biking, ADA 88 miles Floating, fishing, GPS read **Water Trail** Walhonde Water Coal River coalrivergroup.com/P/11/ Kanawha water trail Walhonde_Water_Trail.aspx by the Bring Life Back to Trail Group Boone, the Coal Rivers Group. Lincoln Hemlock Trail

Cellar Park


difficult.

picnic area.

^{*}Some of the websites provide information on the land managers of particular trails but not detailed information of the trails themselves.

LINCOLN COUNTY, WV **NAME OF** LAND LENGTH **LOCATION TYPE USERS WEBSITE* DESCRIPTION TRAIL MANAGER Existing Trails** 0.5 miles Day Hike 2 boat ramps **Non-Motorized Boat Launch** Upper Mud Lincoln wvdnr.gov/hunting/ game fish - largemouth D5WMAareas.shtm#67d5 **A1** Trail **WMA** bass, bluegill, channel catfish Non-Motorized Dog Pool Ridge Upper Mud 1.2 miles Lincoln Day Hike wvdnr.gov/hunting/ game fish - largemouth D5WMAareas.shtm bass, bluegill, channel Trail **WMA** catfish 0.3 miles Lincoln Co, Walking, **Non-Motorized Fitness** Lincoln Primary Care Center Hamlin Fitness Trail Trail **Non-Motorized Hamlin Walking** Lions Club 0.7 miles Lincoln Co, Walking, lincolnprimarycare.com Track & Fitness Fitness Track **B2** Hamlin Trail **Non-Motorized Harts Fitness** City of Harts 0.3 miles Lincoln Walking, Trail Fitness Track Non-Motorized Mid Lake Ridge Upper Mud 7 miles Day Hike, wvdnr.gov/hunting/ Lincoln D5WMAareas.shtm Trail **WMA** Backpacking wvdnr.gov/hunting/ D5WMAareas.shtm **Non-Motorized** Picnic Area Upper Mud 0.7 miles Lincoln Day Hike **WMA** Trail **Water Trail** Walhonde Coal River 88 miles Lincoln, Water Trail coalrivergroup.com/P/11/ Walhonde_Water_Trail.aspx D **Water Trail** Group Kanawha, Boone Hamlin *Some of the websites provide information on the land managers of particular trails but not detailed information of the trails themselves. 34 Hilbert WMA











Mud Lake

Sumerco

Woodville

LINCOLN

Spurlockville

LEGEND

Motorized

Non-Motorized

Byways/Backways

Rail to Trail
Roadside Trail
Blueway

LOGAN COUNTY, WV **Existing Trails** LEGEND Motorized Non-Motorized



Rail to Trail Roadside Trail Blueway Byways/Backways				
Chapmanville	10 A	12		· · · · · · · · · · · · · · · · · · ·
	Chief Logan State Park	· · · · · · · · · · · · · · · · · · ·	17	
119	Logan	10	LOGAN	
	44	D	Man 1	0

ТҮРЕ	NAME OF TRAIL	LAND MANAGER	LENGTH	LOCATION	USERS	WEBSITE*	DESCRIPTION
Non-Motorized A1	Backbone	Chief Logan State Park	3.0 miles	Logan	Day Hike, Mtn Biking, Equestrian	chiefloganstatepark.com	Moderate. Starting Point near park office.
Motorized Trail B	Bearwallow Trail System	Hatifeld McCoy Reg Rec Authority	67 miles	Logan	ATV & Dirtbikes	trailsheaven.com/planyourtrip/ chooseatrail/bearwallow/ default.aspx (MAP) trailsheaven.com/ planyourtrip/chooseatrail/ bearwallow/map.aspx	Known for it's difficult single track and most difficult level trails. Has direct access to food, gas and lodging in Logan.
Non-Motorized A2	Buffalo Trail	Chief Logan State Park	2.2 miles	Logan	Day Hike, Mtn. Biking, Equestrian	chiefloganstatepark.com	Moderate. Starting point is near shelter 1. Short but steep climb
Non-Motorized A3	Cliffside Trail	Chief Logan State Park	1.1 miles	Logan	Day Hike, Mtn Biking, Equestrian	chiefloganstatepark.com	Easy. Begins with a short climb then levels off.
Non-Motorized A4	Coal Mine Trail	Chief Logan State Park	0.8 miles	Logan	Day Hike, Mtn. Biking, Equestrian	chiefloganstatepark.com	Moderate. Follows a mine tram road passing old mine openings and tipple site. Steep drops - children must have supervision.
Byways & Backways C	Country Roads State Byway		139 miles	Logan, Mingo, Boone			
Non-Motorized A5	Fitness Trail	Chief Logan State Park	1 mile	Logan	Day Hike, Mtn. Biking, Equestrian	chiefloganstatepark.com	Multiple exercise stations set up
Non-Motorized A6	Guyandotte Beauty Trail	Chief Logan State Park	1.1 mile	Logan	Day Hike, Mtn Biking, Equestrian	chiefloganstatepark.com	Diffidult. Endangered wildflowers, abandoned coal mines
Non-Motorized A7	Lake Shore Trail	Chief Logan State Park	1.1 mile	Logan	Day Hike, Mtn Biking, Equestrian	chiefloganstatepark.com	Easy. Many spring wildflowers. Begin at lower end of the lake
Motorized D	Rockhouse Trail System	Hatifeld McCoy Reg Rec Authority	89.3 miles	Logan, Mingo	ATV, Dirtbikes	trailsheaven.com/planyourtrip/ chooseatrail/rockhouse/ default.aspx (MAP) trailsheaven.com/ planyourtrip/chooseatrail/ rockhouse/map.aspx	Located between the towns of Gilbert and Man. Largest total mileage of any of the 6 Hatfield trails and offers a wide variety of trails for all difficulty levels.
Non-Motorized A8	Shawnee Trail	Chief Logan State Park	0.5 miles	Logan	Day hike, Mtn Biking, Equestrian	chiefloganstatepark.com	Easy. Start at the amphitheater. Great location for spring wildflowers.
Non-Motorized	Wild Turkey	Chief Logan	1.3 miles	Logan	Day hike,	chiefloganstatepark.com	Moderate. Follows an

Mtn Biking,

Equestrian

Day hike,

Mtn^{*} Biking,

Equestrian

chiefloganstatepark.com

State Park

Chief Logan

State Park

6 miles

Logan

Wilderness Trail

A9

Non-Motorized

A10

old timber road and

intersects with Wilderness

Trail. Construction was paid for by the Nat. Wild Turkey Federation.

Moderate. Begins at

campground. Mostly

easy walking but due

to length is considered Moderate.

LOGAN COUNTY, WV LEGEND Motorize

cisting Trails - Continued

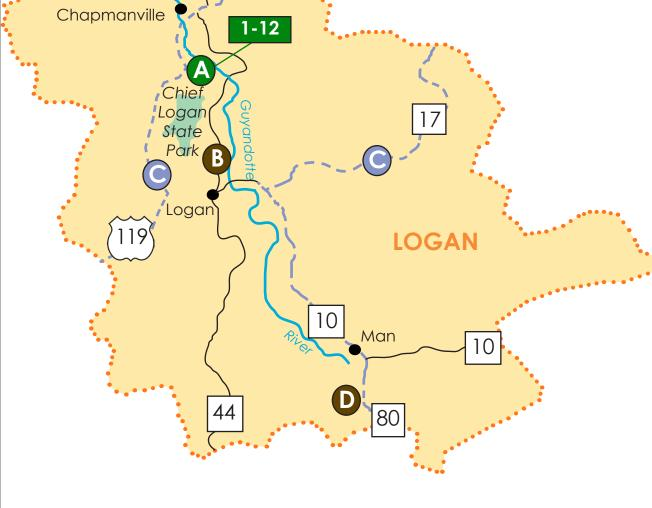
	Motorized
	Non-Motorized
	Rail to Trail
	Roadside Trail
(Blueway
	Byways/Backways

ТҮРЕ	NAME OF TRAIL	LAND MANAGER	LENGTH	LOCATION	USERS	WEBSITE*	DESCRIPTION
Non-Motorized A11	Woodpecker Trail	Chief Logan State Park	2.3 miles	Logan	Day hike, Mtn Biking, Equestrian	chiefloganstatepark.com	Easy. Begin at the first parking area on the right after the park office. Many spring wildflowers can be found here.
Non-Motorized A12	Waterfall Trail	Chief Logan State Park	0.8 miles	Logan	Day hike, Mtn Biking, Equestrian	chiefloganstatepark.com	Moderate. Begins at the first bridge on the left after the office and makes a loop. During the rainy season, one can see a small natural waterfall.

*Some of the websites provide information on the land managers of particular trails but not detailed information of the trails themselves.









MCDOWELL COUNTY, WV

Existing Trails

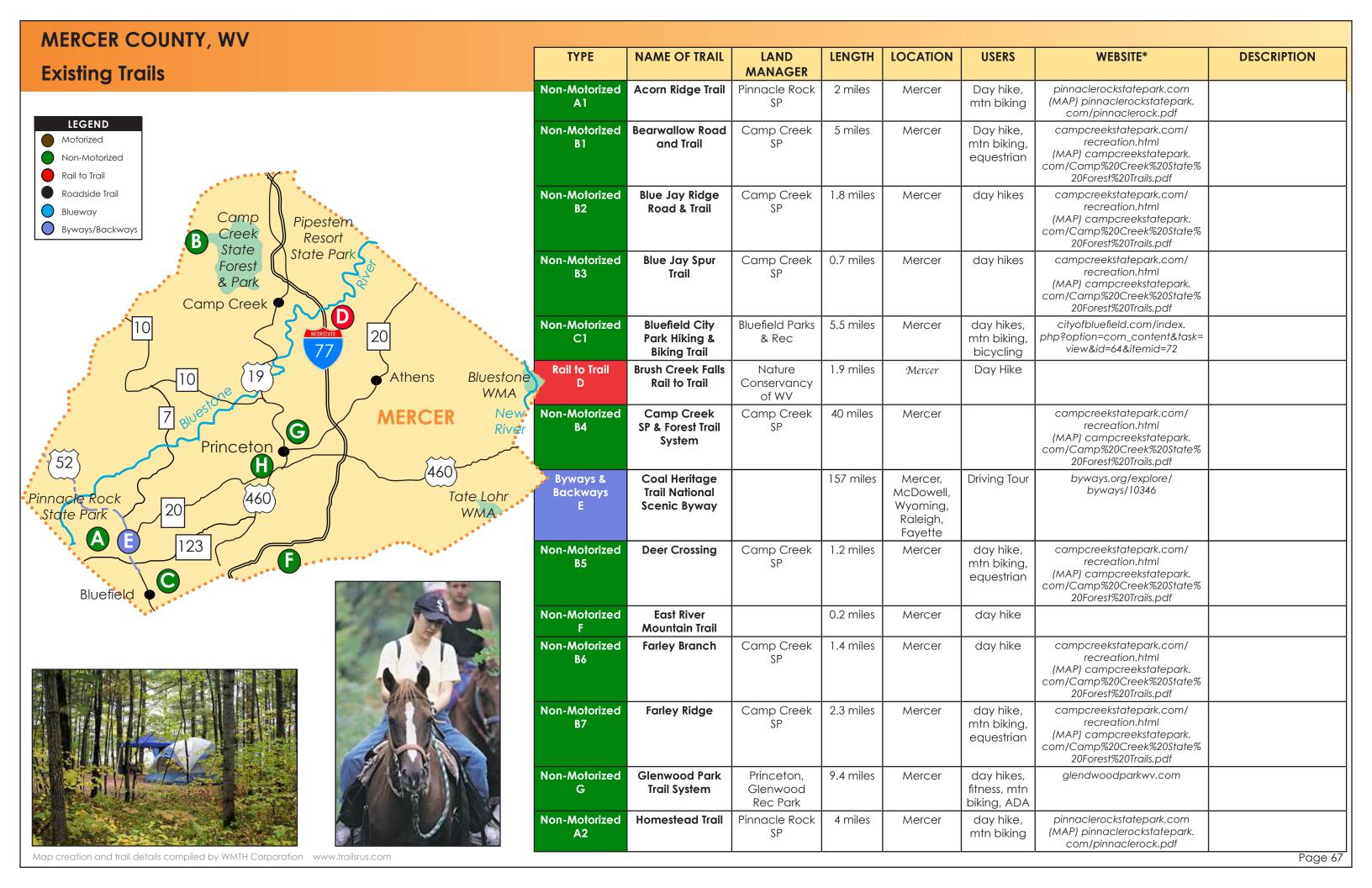


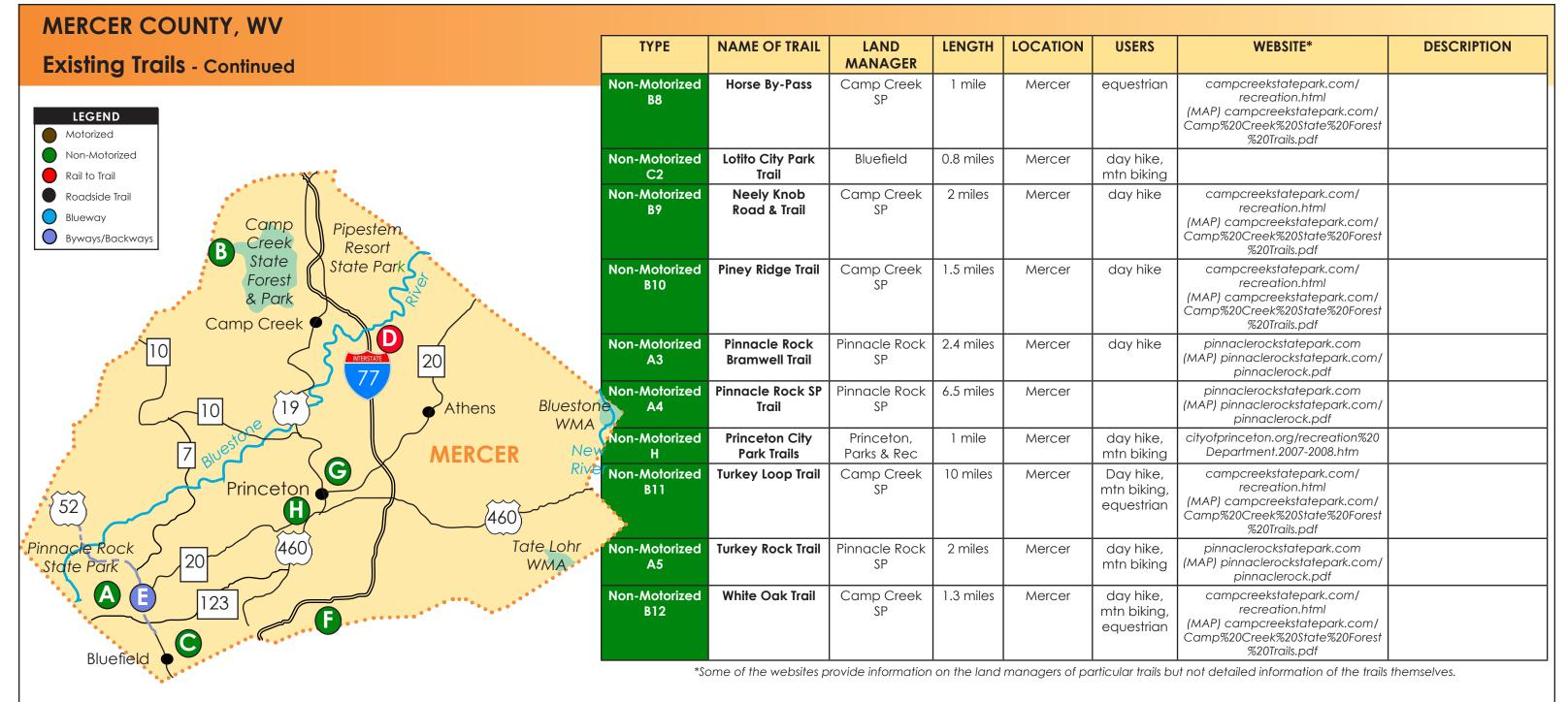
WMA



TYPE	NAME OF	LAND	LENGTH	LOCATION	USERS	WEBSITE*	DESCRIPTION
	TRAIL	MANAGER	LLINOIII	LOCATION	USERS	WEDSHE	DESCRIPTION
Motorized Trail A	Belcher Mountain Trail		4.6 miles	McDowell	ATV, dirt bikes		
Byways & Backways B	Coal Heritage Trail National Scenic Byway		157 miles	McDowell, Wyoming, Mercer, Raleigh, Fayette	Driving Tour	byways.org/explore/byways/10346	Showcases America's industrial heritage. Region commemorates the history and culture of the coal industry. Coal company towns, tipples, railroad structures and reclaimed coal lands.
Non-Motorized C1	Crane Branch	Panther WMA	0.5 miles	McDowell	day hike	pantherstateforest.com/recreation. html (MAP) pantherstateforest.com/ Panther_map.pdf	looped trail featuring Buzzard Roost Overlook
Non-Motorized C2	Drift Branch	Panther State Forest	1.5 miles	McDowell	day hike	pantherstateforest.com/recreation. html	Difficult. Picnic area to fire tower at forest's highest point. Oak forest. Steep grades reward hikers w/panoramic view of VA, KY, WV.
Water Trail D	Elkhorn Creek Fishing Trail	New River Gorge National River	17.6 miles	McDowell	water trail	http://sites.google.com/site/ mcdowellcountywvtourism/Home/ hunting-and-fishing-in-mcdowell- county/fishing-information-for- mcdowell-county	Most prolific rainbow trout stream in WV
Non-Motorized C3	Fire Tower Trail	Panther WMA	0.3 miles	McDowell	day hike	pantherstateforest.com/recreation. html (MAP) pantherstateforest.com/ Panther_map.pdf	featuring a fire tower located at 2100 ft elevation
Non-Motorized C4	George's Fork Trail	Panther State Forest	0.5 miles	McDowell	day hike	mountaintravelguide.com/ hiking%20trails/westvirginia/ mcdowell/georgesforktrail.htm	Trail leads to Buzzard's Roost Overlook.
Non-Motorized C5	Hurricane Branch Trail	Panther State Forest	1.3 miles	McDowell	day hike	pantherstateforest.com/recreation. html	
Motorized E	Indian Ridge Trail System	Hatfield- McCoy Reg Rec Authority	120.8 miles	McDowell	ATV, dirt bikes	trailsheaven.com/planyourtrip/ chooseatrail/indianridge/default. aspx (MAP) trailsheaven.com/ planyourtrip/chooseatrail/ indianridge/map.aspx	Has 1 trailhead with a 2-acre parking area and restrooms. Offers a nice variety of trails for all difficulty levels. Offers community access to Norfolk and Keystone.
Non-Motorized C6	Loop Trail	Panther State Forest	1.5 miles	McDowell	day hike	pantherstateforest.com/recreation. html	
Non-Motorized F	McDowell County Trail	Gary	1 mile	McDowell	day hike, mtn biking		
Non-Motorized C7	Twin Rocks	Panther State Forest	1 mile	McDowell	day hike	pantherstateforest.com/recreation. html	
Motorized G	Trail to Burke Mountain		4.6 miles	McDowell	ATV, dirt bikes		
Non-Motorized C8	White Oak Trail	Panther State Forest	1 mile	McDowell	day hike	pantherstateforest.com/recreation. html	

^{*}Some of the websites provide information on the land managers of particular trails but not detailed information of the trails themselves.

















Page 68

MINGO COUNTY, WV **Existing Trails** Backpacking on the Trails LEGEND Laurel Creek Motorized Non-Motorized 65 Lenore Rail to Trail Roadside Trail Blueway Byways/Backways Matewan **MINGO**

Buffalo Mountain Trail

ТҮРЕ	NAME OF TRAIL	LAND MANAGER	LENGTH	LOCATION	USERS	WEBSITE*	DESCRIPTION
Motorized Trail A	Buffalo Mountain Trail	Hatfield- McCoy Reg. Rec Authority	86.3 miles	Mingo	ATV & Dirtbikes	trailsheaven.com/planyourtrip/ chooseatrail/buffalomountain/ default.aspx (MAP) trailsheaven.com/ planyourtrip/chooseatrail/ buffalomountain/map.aspx	Has 2 trailheads, one south of Williamson and the other in Matewan (which also connects to Delbarton). Most historic trail and has the most single track mileage with over 20 new miles.
Non-Motorized B	Burch High School Walking Track		0.2 miles	Mingo	Walking Track		
Byways/ Backways C	Country Roads State Scenic Byway		139 miles	Minto, Boone, Logan			
Non-Motorized D	Flood Wall Path	Williamson	1.3 miles	Mingo	Day Hike & Mtn Biking		
Non-Motorized E	Lakeside Trail	Laurel Lake WMA	1.5 miles	Mingo	Day Hike	laurellakewma.com/recreation. html	
Non-Motorized F	Matewan Floodwall Trail	Hatfield- McCoy Reg. Rec Authority	0.4 miles	Mingo	ATV & Dirtbikes	ww.mcra-wv.org/?q=node/6 www.matewan.com	Offers beautiful views of the Tug River, historic graphics embedded in the floodwall. Brochure available at Visitor Center.
Non-Motorized G	Robinson Drive Trail		0.5 miles	Mingo	Walking & Biking		
Motorized H	Rockhouse Trail System	Hatfield- McCoy Reg. Rec Authority	89.3 miles	Logan, Mingo	ATV & Dirtbikes	trailsheaven.com/planyourtrip/ chooseatrail/rockhouse/default. aspx	Trail ranges from easiest to extremely difficult. Direct access to Man and Gilbert, WV.
Non-Motorized	Williamson High School Track	Williamson High School	1 mile	Mingo	agricular trails	but not detailed information of the t	rails thomsolves

*Some of the websites provide information on the land managers of particular trails but not detailed information of the trails themselves.



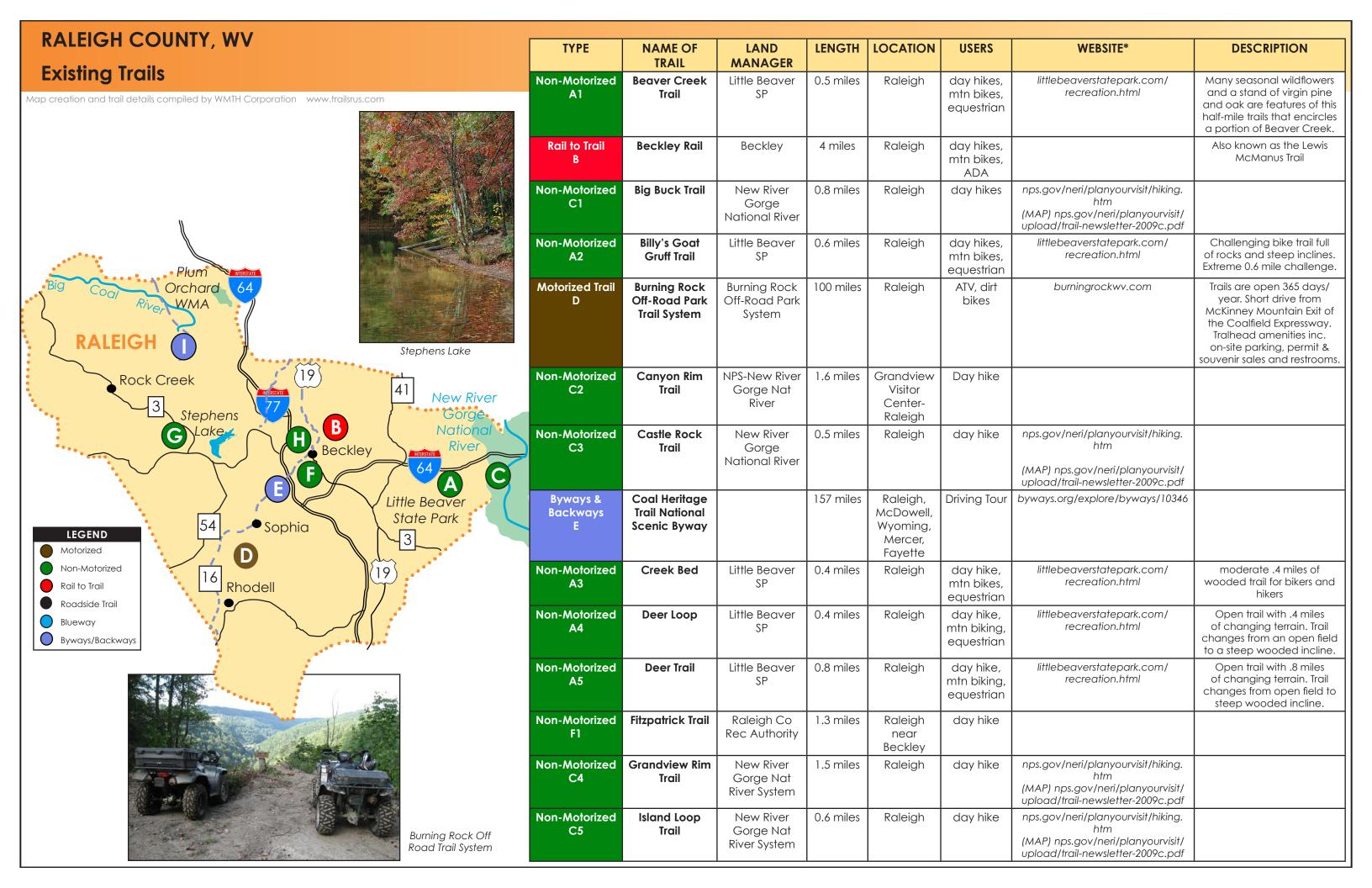




Fishing Opportunities at Laurel Lake WMA

R.D. Bailey

Lake



RALEIGH COUNTY, WV

Existing Trails - Continued



TYPE	NAME OF	LAND MANAGER	LENGTH	LOCATION	USERS	WEBSITE*	DESCRIPTION
Non-Motorized G	TRAIL Lake Stephens Mtn Bike &	Raleigh Co. Rec Authority	4.6 miles	Raleigh	day hike, mtn biking	earthwindandtire.us	Gary Morefield - Earth, Wind & Tire Cycline (304) 673-5002.
Non-Motorized A6	Hiking Trail Laurel Creek Crossing	Little Beaver SP	1.8 miles	Raleigh	day hike, mtn biking, equestrian	littlebeaverstatepark.com/ recreation.html	Scenery ranges from deep woods to open meadows. Gentle loop trail that follows Laurel Run Creek.
Non-Motorized A7	Nature Ridge Trail	Little Beaver SP	0.8 miles	Raleigh	day hike, mtn biking, equestrian	littlebeaverstatepark.com/ recreation.html	Has an incline, sometimes steep that follows the ridge above the lake.
Non-Motorized H	New River Park Trail		0.6 miles	Raleigh			
Byway & Backways I	Paint Creek State Scenic Byway		42 miles	Raleigh, Fayette, Kanawha	Driving Tour		
Non-Motorized C6	Park Loop Trail	New River Gorge River	1 mile	Raleigh		nps.gov/neri/planyourvisit/hiking. htm (MAP) nps.gov/neri/planyourvisit/ upload/trail-newsletter-2009c.pdf	
Non-Motorized A8	Railroad Grade	Little Beaver SP	1.95 miles	Raleigh	day hike, mtn biking, equestrian	littlebeaverstatepark.com/ recreation.html	Scenery ranges from deep woods to open meadows. Gentle loop trail follows Laurel Run Creek
Non-Motorized A9	Rhododendron Run Trail	Little Beaver SP	2.5 miles	Raleigh	day hike, mtn biking, equestrian	littlebeaverstatepark.com/ recreation.html	Longest in the park. Follows park boundary with extreme terrain challenges to bikers and hikers.
Non-Motorized C7	Royal Trail	New River Gorge Nat. River	2.6 miles	Raleigh		nps.gov/neri/planyourvisit/hiking. htm (MAP) nps.gov/neri/planyourvisit/ upload/trail-newsletter-2009c.pdf	
Non-Motorized F2	Soccer Fields Trail	Beckley	1.5 miles	Raleigh	day hike		
Non Motorized C8	Terry Top Trail	New River Gorge National River	1.6 miles	Raleigh		nps.gov/neri/planyourvisit/hiking. htm (MAP) nps.gov/neri/planyourvisit/ upload/trail-newsletter-2009c.pdf	
Non-Motorized A10	Topper's Ridge	Little Beaver SP	0.6 miles	Raleigh	day hike, mtn biking, equestrian	littlebeaverstatepark.com/ recreation.html	Rocky trail. Considered to be a moderate to extreme trail for bikers.
Non-Motorized C9	Tunnel Trail	New River Gorge Nat. River	0.3 miles	Raleigh	day hike	nps.gov/neri/planyourvisit/hiking. htm (MAP) nps.gov/neri/planyourvisit/ upload/trail-newsletter-2009c.pdf	
Non-Motorized C10	Turkey Spur	New River Gorge Nat. River	2 miles	Raleigh	day hike	nps.gov/neri/planyourvisit/hiking. htm (MAP) nps.gov/neri/planyourvisit/ upload/trail-newsletter-2009c.pdf	
Non-Motorized C11	Woodland Loop	New River Gorge Nat. River	0.6 miles	Raleigh	day hike	nps.gov/neri/planyourvisit/hiking. htm (MAP) nps.gov/neri/planyourvisit/ upload/trail-newsletter-2009c.pdf	

^{*}Some of the websites provide information on the land managers of particular trails but not detailed information of the trails themselves.

SUMMERS COUNTY, WV Existing Trails LEGEND Motorized Non-Motorized Rail to Trail Roadside Trail Blueway Green Byways/Backways Sulphur New Rive Gorge Springs National Alderson **SUMMERS** Hinton 3 GRiver Bluestone State Park Bluestone WMA National 1-7 Scenic River Bluestone Lake Pipestem **Pipestem** State Resort New River Bridge in Fog (left) Example of wildflowers in area

(right)

Г	7//57		14115	15110511	1004701		14/50 0175*	DECODINE
	TYPE	NAME OF TRAIL	LAND MANAGER	LENGTH	LOCATION	USERS	WEBSITE*	DESCRIPTION
	Non-Motorized A1	Barton Ridge Trail	Bluestone WMA	1.3 miles	Summers	Day Hike	bluestonewma.com/recreation. html	
	Non-Motorized A2	Bertha Trail	Bluestone WMA	1.3 miles	Summers	Day Hike	bluestonewma.com/recreation. html	
Ì	Non-Motorized B1	Big Branch Loop Trail	NPS-New River Gorge	2 miles	Summers Co Sandstone	Day Hike		
	Non-Motorized C	Big Branch Trail	New River Gorge National River Trail	1.9 miles	Summers	Day Hike	nps.gov/neri/planyourvisit/hiking. htm (MAP) nps.gov/planyourvisit. upload/Trail-newsletter-2009c.pdf	
	Non-Motorized D	Bluestone Turnpike Trail	NPS- Bluestone Nat. Scenic River	7.2 miles	Summers	Day Hike, backpacking, mtn biking		
	Non-Motorized A3	Buffalo Creek Trail	Bluestone WMA	2.8 miles	Summers	Day Hike	bluestonewma.com/recreation. html	
	Non Motorized E1	Canyon Rim Trail	Pipestem SRP	0.7 miles	Summers	Day Hike		
	Non-Motorized A4	Cedar Branch Trail	Bluestone WMA	1.5 miles	Summers	Day Hike	bluestonewma.com/recreation. html	Campgrounds but not specific trails.
	Non-Motorized E2	Cottage Trail	Pipestem SRP	0.2 miles	Summers	Day Hike, Cross Country Skiing		
	Non-Motorized E3	County Line Trail	Pipestem SRP	1.9 miles	Summers	Day Hike, Mtn Biking, Equestrian		
	Non-Motorized A5	Crumps Bottom Road Trail	Bluestone WMA	5 miles	Summers	Day Hike	bluestonewma.com/recreation. html	Campgrounds but not specific trails
	Non-Motorized E4	Den Tree Trail	Pipestem SRP	0.6 miles	Summers	Day Hike	pipestemresort.com	
	Non-Motorized E5	Dogwood Trail	Pipestem SRP	0.6 miles	Summers	Day Hike	pipestemresort.com	
	Non-Motorized E6	Farley Loop	Pipestem SRP	3 miles	Summers	Day Hike	pipestemresort.com	
	Non-Motorized F	Gwinn Ridge Trail	New River Gorge National River	3 miles	Summers	Day Hike	nps.gov/neri/planyourvisit/hiking. htm (MAP) nps.gov/neri/planyourvist/ upload/Trail-newsletter-2009c.pdf	Loop trail descending through a rocky forest. scenic views of the gorge.
	Non-Motorized E7	Lake Shore Trail	Piipestem SRP	2.2 miles	Summers	Day Hike, Mtn Biking, Equestrian, Cross County Skiing	pipestemresort.com	
	Non-Motorized E8	Lakeview Trail	Pipestem SRP	0.4 miles	Summers	Day Hike, Mtn Biking, Equestrian, Cross County Skiing	pipestemresort.com pipestemresort.com/forms/ pipestem_Park_map.pdf	
	Non-Motorized E9	Law Hollow Trail	Pipestem SRP	0.5 miles	Summers	Day Hike, Mtn Biking, Equestrian, Cross County Skiing	pipestemresort.com pipestemresort.com/forms/ pipestem_Park_map.pdf	
	Non-Motorized E10	Lick Hollow Trail	Pipestem SRP	1.6 miles	Summers	Day Hike, cross country skiing	pipestemresort.com pipestemresort.com/forms/ pipestem_Park_map.pdf	

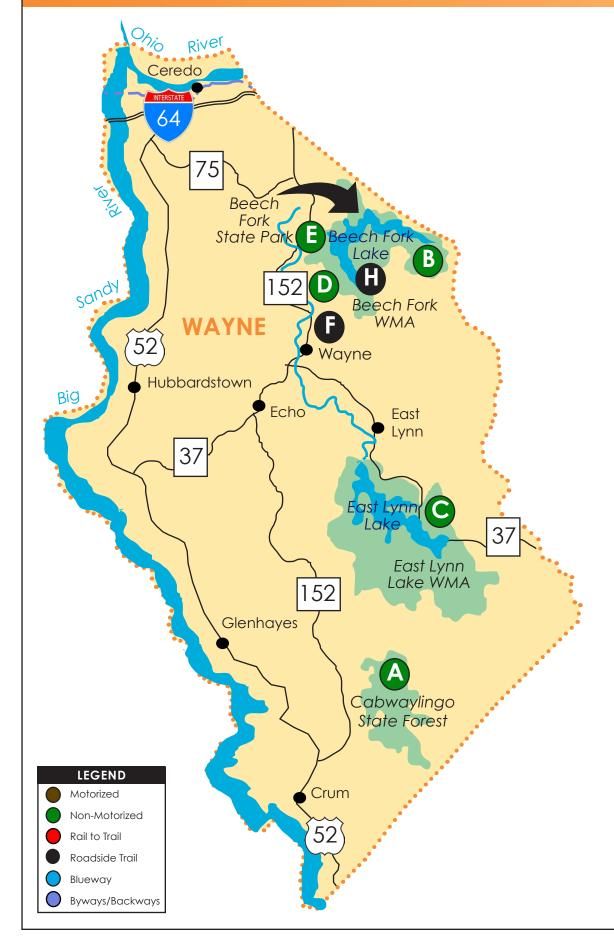
SUMMERS COUNTY, WV Existing Trails - Continued LEGEND Motorized Non-Motorized Rail to Trail Roadside Trail Blueway Green Byways/Backways Sulphur Gorge Springs National Alderson **SUMMERS** Hinton Bluestone State Park Bluestone WMA Bluestone National 1-7 Scenic River Bluestone Lake Pipestem **Pipestem** State Resort Sandstone Falls (left)

Long Hollow Trail (right)

TYPE	NAME OF TRAIL	LAND MANAGER	LENGTH	LOCATION	USERS	WEBSITE*	DESCRIPTION
Non-Motorized E11	Long Branch Trail	Pipestem SRP	0.3 miles	Summers	Day Hike, mtn biking	pipestemresort.com pipestemresort.com/forms/pipestem_ Park_map.pdf	
Roadside Trail G	Lower Greenbrier Driving Tour		30.7 miles	Summers	Bicycling		
Byway & Backways H	Farm Heritage Road Backway		27 miles	Summers and others	Driving Tour		
Byways & Backways I	Lower Greenbrier River Byway		18 miles	Summers	Driving Tour		
Non-Motorized E12	North Side Trail	Pipestem SRP	0.5 miles	Summers	Day hike, cross country skiing	pipestemresort.com pipestemresort.com/forms/pipestem_ Park_map.pdf	
Non-Motorized E13	Pipestem Knob	Pipestem SRP	19.5 miles	Summers	Day hike	pipestemresort.com pipestemresort. com/forms/pipestem_Park_map.pdf	
Non-Motorized A6	Red Sulphur Turnpike	Bluestone WMA	2 miles	Summers	Day Hike, Mtn Biking	bluestonewma.com/recreation.html	
Non-Motorized E14	River Trail	Pipestem SRP	5.3 miles	Summers	Day Hike, mtn biking, equestrian	pipestemresort.com	
Non-Motorized B2	Sandstone Falls Boardwalk	New River Gorge National River	0.2 miles	Summers - Sandstone	Day Hike ADA	nps.gov/neri/planyourvisit/hiking.htm (Map) nps.gov/neri/planyourvisit/ hiking.htm (MAP) nps.gov/neri/planyourvist/ upload/Trail-newsletter-2009c.pdf	
Non-Motorized E15	South Side Trail	Pipestem SRP	0.6 miles	Summers	Day hike, cross country skiing	pipestemresort.com	
Non-Motorized E16	Turkey Spur Trail	Pipestem RSP	0.4 miles	Summers	Day hike, cross country skiing	pipestemresort.com	
Non-Motorized A7	Upper Shanklin's Ferry Trail	Bluestone WMA	1.5 miles	Summers	Day Hike, Mtn biking	bluestonewma.com/recreation.html	
Non-Motorized J1	Big Pine Trail	Bluestone SP	1.7 miles	Summers	day hike	bluestonewma.com/recreation.html	
Non-Motorized J2	Boundary Trail	Bluestone SP	2 miles	Summers	day hike	bluestonewma.com/recreation.html	
Non-Motorized J3	Cabin Trail	Bluestone SP	0.4 miles	Summers	day hike	bluestonewma.com/recreation.html	
Non-Motorized J4	Giles, Fayette & Kanawha Turnpike	Bluestone SP	1 miles	Summers	day hike	bluestonewma.com/recreation.html	
Non-Motorized J5	Overlook Trail	Bluestone SP	0.5 miles	Summers	day hike	bluestonewma.com/recreation.html	
Non-Motorized J6	Rhododendron Trail	Bluestone SP	0.8 miles	Summers	day hike	bluestonewma.com/recreation.html	
Non-Motorized J7	Riverview Trail	Bluestone SP	1.6 miles	Summers	day hike	bluestonewma.com/recreation.html	

WAYNE COUNTY, WV

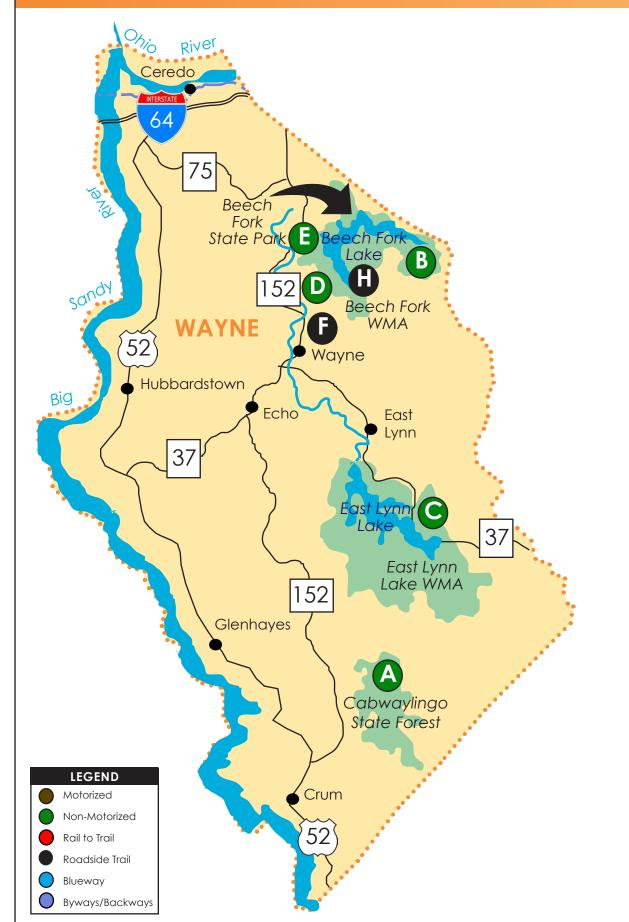
Existing Trails



TYPE	NAME OF TRAIL	LAND MANAGER	LENGTH	LOCATION	USERS	WEBSITE*	DESCRIPTION
Non-Motorized A1	Ash Branch Trail	Cabwaylingo State Forest	1 mile	Wayne	day hike	www.cablingo.com	
Non-Motorized B1	Beaver Pond Trail	USACE-Beech Fork Lake	1.3 mile	Wayne	day hike		
Non-Motorized A2	Beech Ridge	Cabwaylingo State Forest	2 miles	Wayne	day hike	www.cablingo.com	
Non-Motorized C1	Below Dam Trail	USACE-East Lynn Lake	0.5 miles	Wayne	day hike	corpslakes.usace.army.mil/visitors/ projects.cfm?id=H105190#Activity	
Non-Motorized D1	Coal Mine Trail	Beech Fork SP	0.5 miles	Wayne	day hike		
Non-Motorized A3	Copely Trail	Cabwaylingo State Forest	3 miles	Wayne	day hike	www.cablingo.com	
Non-Motorized C2	East Fork Trail	USACE-East Lynn Lake	2 miles	Wayne	day hike	Irh.usace.army.mil/projects/lakes/ elt/	Moderate terrain, creek crossings, rocky terrain, mowed portions
Non-Motorized B2	Goose Neck Trail	Beech Fork SP	2 miles	Wayne	day hike		
Non-Motorized A4	Indian Trail	Cabwaylingo State Forest	3 miles	Wayne	day hike	www.cablingo.com	
Non-Motorized C3	Lakeside Trail	USACE-East Lynn Lake	1.8 miles	Wayne	day hike	lrh.usace.army.mil/projects/lakes/ elt/	
Non-Motorized D2	Lost Trail	Beech Fork P	2.8 miles	Wayne	day hike, mtn biking	(MAP) beechforksp.com/ beechfork.pdf	Also connects to Mary Davis Trail
Non-Motorized A5	Martin Ridge Trail	Cabwaylingo State Forest	1.5 miles	Wayne	day hike	www.cablingo.com	
Non-Motorized E	Mary Davis Trail	Wayne Co. Commission	4.5 miles	Wayne	day hike, mtn biking, backpacking		
Roadside Trail F	Millers Fork/ Beech Fork Loop		23.4 miles	Wayne			
Non-Motorized D3	Nature Trail	Beech Fork SP	0.8 miles	Wayne		(MAP) beechforksp.com/ beechfork.pdf	
Non-Motorized D4	New Trail	Beech Fork SP		Wayne	day hike	(MAP) beechforksp.com/ beechfork.pdf	
Non-Motorized D5	North Ridge Trail	Beech Fork Trail System	0.6 miles	Wayne			
Non-Motorized A6	Overlook Rock Trail	Cabwaylingo State Forest	1.5 miles	Wayne	day hike, mtn biking		
Non-Motorized D6	Overlook Trail	Beech Fork SP	1 mile	Wayne		(MAP) beechforksp.com/ beechfork.pdf	
Non-Motorized C4	Overlook Trail	USACE-East Lynn Lake	1.5 miles	Wayne	day hike	Irh.usace.army.mil/projects/lakes/ elt/	overlook area and lakeside. Moderate difficulty
Non-Motorized D7	Physical Fitness Trail	Beech Fork SP	0.8 miles	Wayne	day hike, mtn biking, fitness ADA		
Non-Motorized G	Prices Creek Trail		2.6 miles	Wayne, Cabell	day hike		

WAYNE COUNTY, WV

Existing Trails - continued



ТҮРЕ	NAME OF TRAIL	LAND MANAGER	LENGTH	LOCATION	USERS	WEBSITE*	DESCRIPTION
Non-Motorized B3	Rock Hollow Trail	USACE-Beech Fork Lake	0.5 miles	Wayne	day hike	Irh.usace.army.mil/projects/lakes/ BBF/	
Non-Motorized A7	Sleepy Hollow Trail	Cabwaylingo State Forest	2 miles	Wayne	day hike	www.cabwaylingo.com	
Non-Motorized B4	Spillway Trail	USACE-Beech Fork Lake	1.4 mile	Wayne	day hike	Irh.usace.army.mil/projects/lakes/ BBF/	
Non-Motorized A8	Spruce Creek Trail	Cabwaylingo State Forest	1 mile	Wayne	day hike	www.cabwaylingo.com	
Non-Motorized B5	Twin Coves Trail	USACE-Beech Fork Lake	3 miles	Wayne	day hike	Irh.usace.army.mil/projects/lakes/ BBF/	
Roadside Trail H	Wilson Creek Loop	Beech Fork Lake Bikeway		Wayne	bicycling	Irh.usace.army.mil/projects/lakes/ BBF/	

^{*}Some of the websites provide information on the land managers of particular trails but not detailed information of the trails themselves.



Beech Fork Lake Triathalon Competition

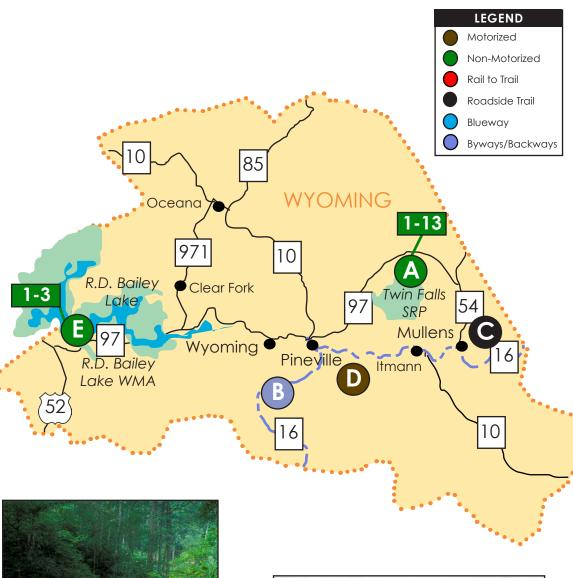


Forest Trail



Cabwaylingo State Forest

WYOMING COUNTY, WV Existing Trails





Pinnacle Creek Trail System

*Some of the websites provide information on the land managers of particular trails but not detailed information of the trails themselves.

Twin Falls State Resort Park

Map creation and trail details compiled by WMTH Corporation www.trailsrus.com

TYPE	NAME OF TRAIL	LAND MANAGER	LENGTH	LOCATION	USERS	WEBSITE*	DESCRIPTION
Non-Motorized A1	Buck Run	Twin Falls SP	0.8 miles	Wyoming	Day Hike	twinfallsresosrt.com/recreation.html (MAP) twinfallsresort.com/ TwinFallsStateParkTraileGuide.pdf	
Non-Motorized A2	Cliff Side Trail	Twin Falls SP	3 miles	Wyoming County	Day Hike	twinfallsresort.com/recreation.html (map) twinfallsresort.com/ TwinFallsStateParkTraileGuide.pdf	
Byways/ Backways B	Coal Heritage Trail National Scenic Byway		157 miles	Wyomng, McDowell, Mercer, Raleigh, Fayette Co.	Driving Tour	byways.org/explore/byways/10346	
Non-Motorized A3	Falls Trail	Twin Falls SP	0.8 miles	Wyoming County	Day Hike	twinfallsresort.com/recreation.html (map) twinfallsresort.com/ TwinFallsStateParkTraileGuide.pdf	
Non-Motorized A4	Hemlock Trail	Twin Falls SP	2 miles	Wyoming County	Day Hike	twinfallsresort.com/recreation.html (map) twinfallsresort.com/ TwinFallsStateParkTraileGuide.pdf	
Non-Motorized A5	Horsepen Knob Trail	Twin Falls SP	3.5 miles	Wyoming County	Day Hike	twinfallsresort.com/recreation.html (map) twinfallsresort.com/ TwinFallsStateParkTraileGuide.pdf	
Non-Motorized A6	Huckleberry Trail	Twin Falls SP	1.3 miles	Wyoming County	Day Hike	twinfallsresort.com/recreation.html (map) twinfallsresort.com/ TwinFallsStateParkTraileGuide.pdf	
Non-Motorized A7	Moonshiner's Trail	Twin Falls SP	3.3 miles	Wyoming County	Day Hike & mtn biking	twinfallsresort.com/recreation.html (map) twinfallsresort.com/ TwinFallsStateParkTraileGuide.pdf	
Roadside Trail C	Mullens Historic Walking Tour	Downtown Mullens	0.5 miles	Wyoming County	Day Hike		
Von-Motorized A8	Nature Trail	Twin Falls SP	1.3 miles	Wyoming County	Day Hike	twinfallsresort.com/recreation.html (map) twinfallsresort.com/ TwinFallsStateParkTraileGuide.pdf	
Non-Motorized A9	Pathfinder Trail	Twin Falls SP	2.5 miles	Wyoming County	Day Hike	twinfallsresort.com/recreation.html (map) twinfallsresort.com/ TwinFallsStateParkTraileGuide.pdf	
Motorized Trail D	Pinnacle Creek Trail System	Hatfield McCoy Reg Rec Authority Trail System	71.6 miles	Wyoming County	ATV and Dirtbikes	trailsheaven.com/planyourtrip/ chooseatrail/pinnaclecreek/ default.aspx (map) trailsheaven.com/ planyourtrip/chooseatrail/ pinnaclecreek/map.aspx	Known for its breathtaking scenic views and is located less than one hour from world class whitewater rafting and a snow skiing resort.
Non-Motorized A10	Poke Hollow Trail	Twin Falls SP	3.5 miles	Wyoming County	Day Hike	twinfallsresort.com/recreation.html (map) twinfallsresort.com/ TwinFallsStateParkTraileGuide.pdf	
Non-Motorized A11	Rocky Road Trail	Twin Falls SP	3 miles	Wyoming County	Day Hike & Mtn Biking	twinfallsresort.com/recreation.html (map) twinfallsresort.com/ TwinFallsStateParkTraileGuide.pdf	
Non-Motorized A12	Still Run Ridge	Twin Falls SP	2.5 miles	Wyoming County	Day Hike	twinfallsresort.com/recreation.html (map) twinfallsresort.com/ TwinFallsStateParkTraileGuide.pdf	
Non-Motorized A13	Twin Oaks	Twin Falls SP	0.3 miles	Wyoming County	Day Hike ADA	twinfallsresort.com/recreation.html (map) twinfallsresort.com/ TwinFallsStateParkTraileGuide.pdf	
Non-Motorized E1	Fishing Trail	USACE-RD Bailey Dam	0.5 miles	Wyoming County	Day Hike	lrh.usace.army.mil/projects/ lakes/rdb	Located at Salt River, Ridge Top and Justice Trails
Non-Motorized E2	Justice Trail	USACE-RD Bailey Dam	0.8 miles	Wyoming County	Day Hike	lrh.usace.army.mil/projects/ lakes/rdb	Located at Salt River, Ridge Top and Justice Trails
Non-Motorized E3	Salt River Trail	USACE-RD Bailey Dam	1 mile	Wyoming County	Day Hike	lrh.usace.army.mil/projects/ lakes/rdb	Located at Salt River, Ridge Top and Justice Trails